Planning Committee

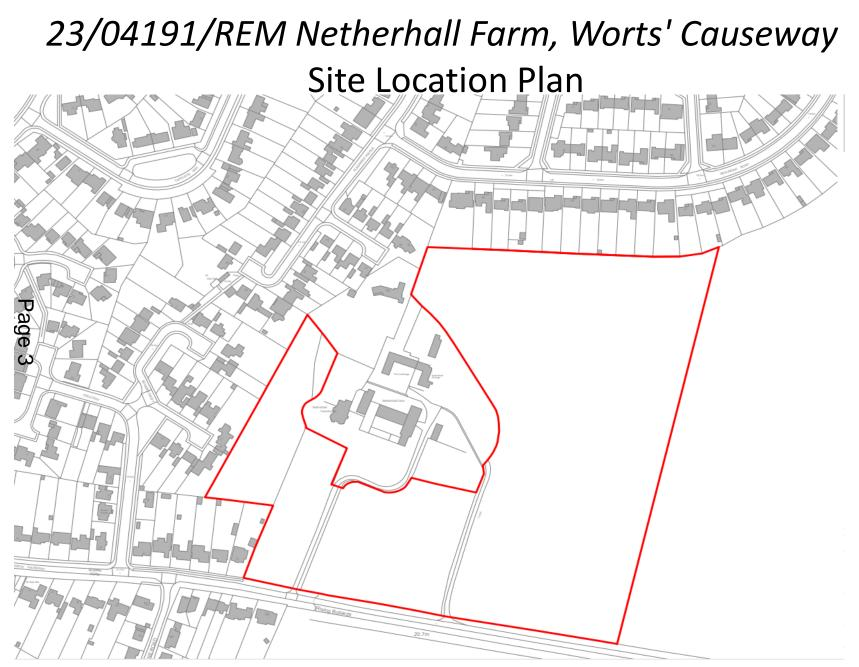
ag



GREATER CAMBRIDGE Agenda Item 9

1

MAJOR APPLICATIONS



23/04191/REM Site Layout/Ground Floor Plan



23/04191/REM Street Elevations









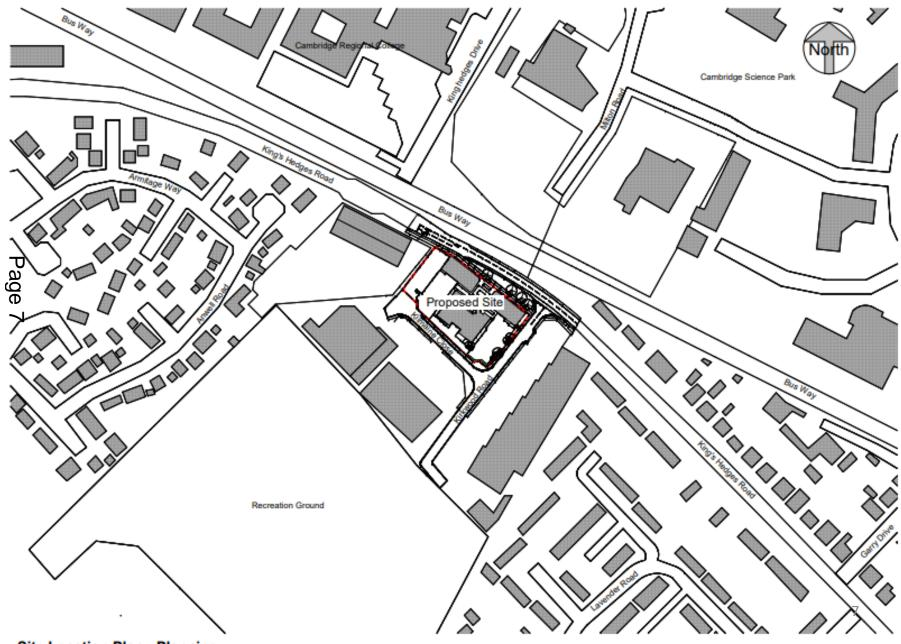
. . .

23/04289/FUL

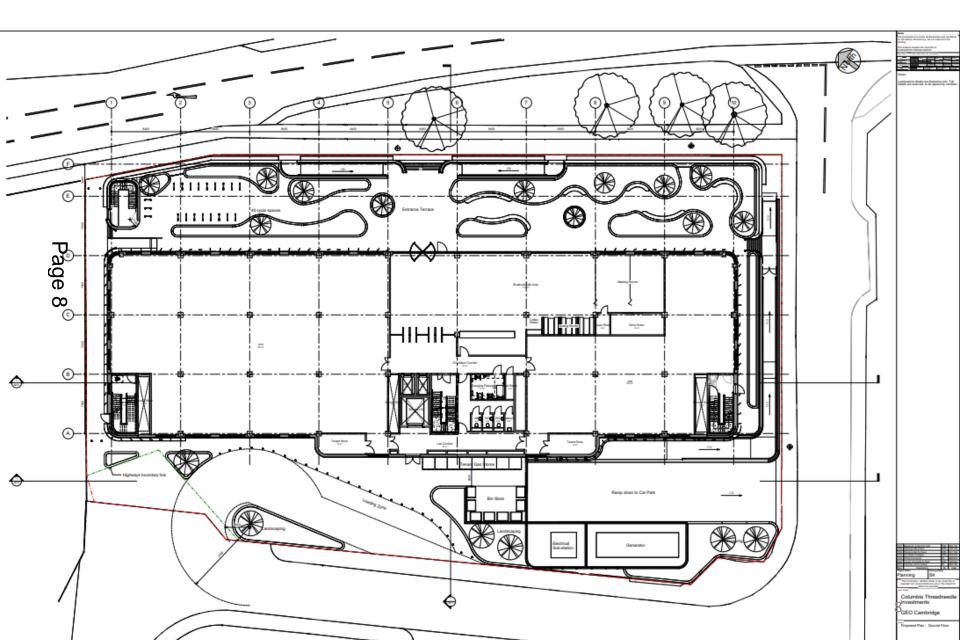
Demolition of existing buildings and structures, and erection of building (Class E(g)i/ii) with associated access, site infrastructure, landscaping and car and cycle parking provision.

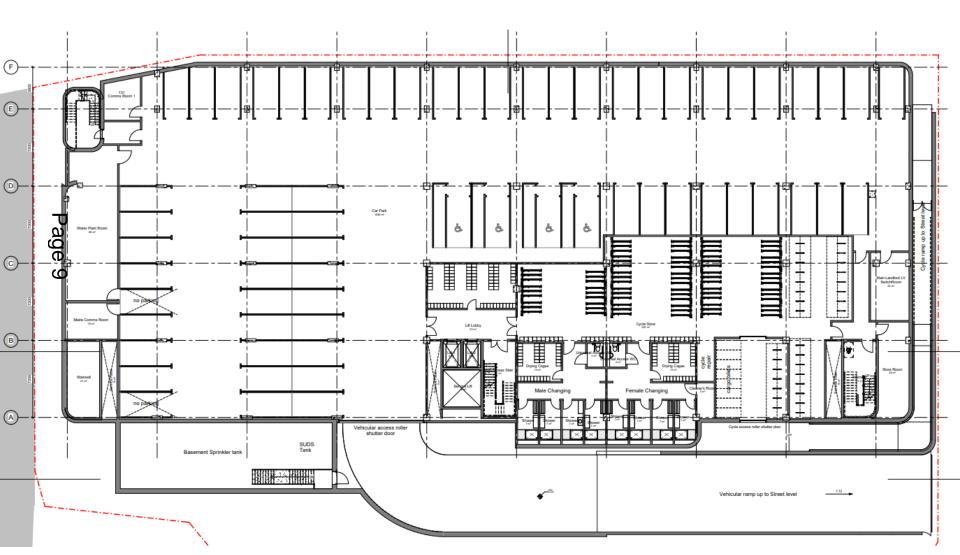
Brookmount Court Kirkwood Road Cambridge Cambridgeshire CB4 2QH

Location Plan



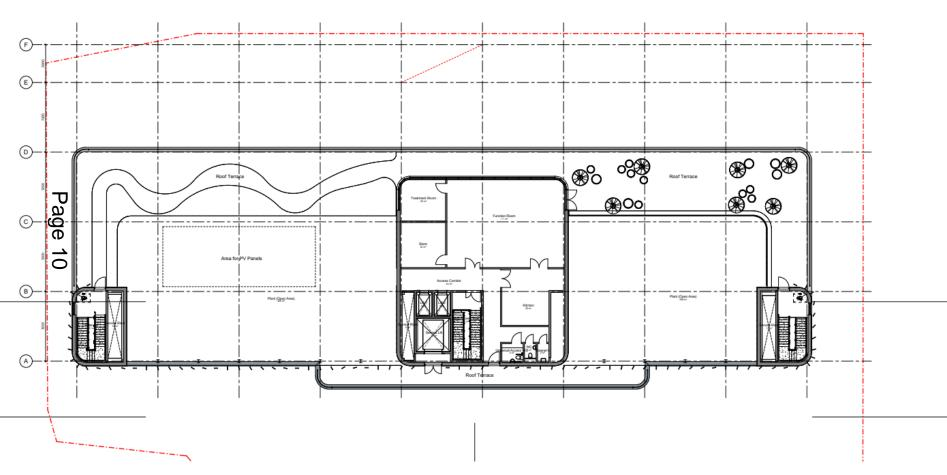
Ground floor

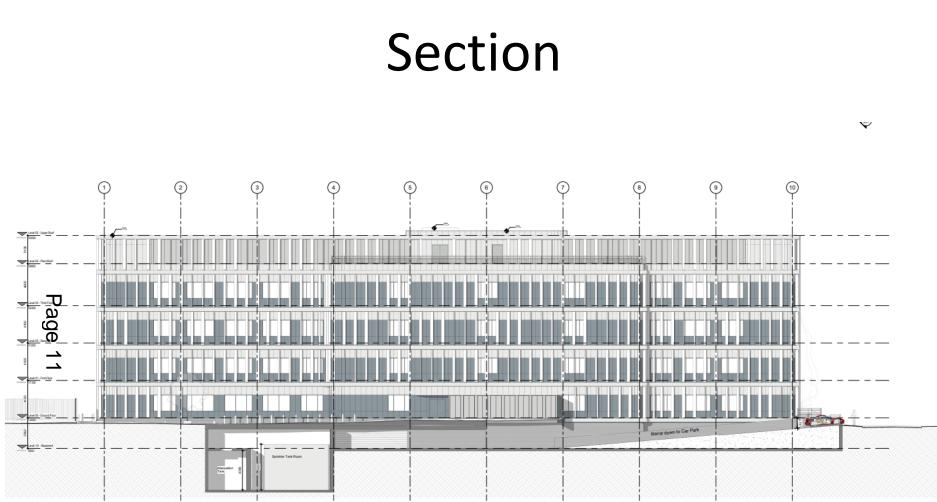




Basement

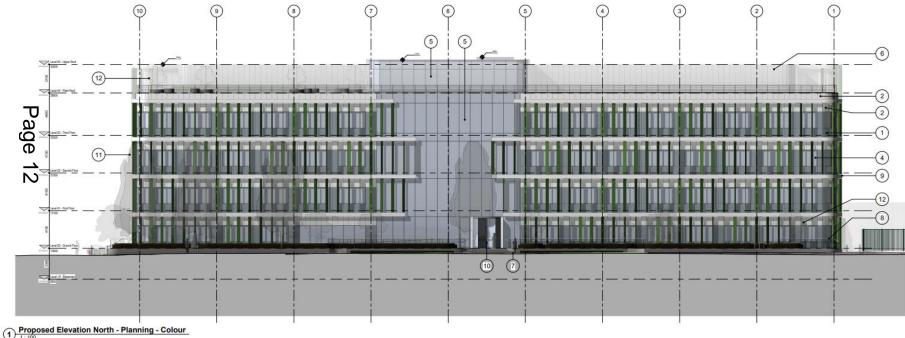
Roof terrace



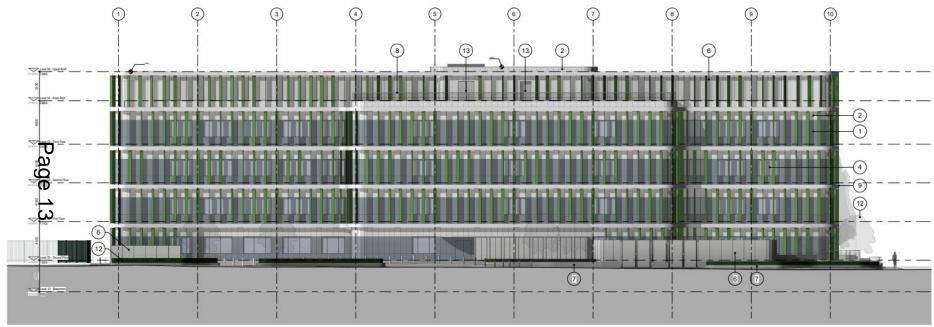


1) Section C-C - Planning

Elevation north



Elevation south



1 Proposed Elevation South - Planning - Colour

Façade visualisation



Façade visualisation



Landscaping

ENTRANCE TERRACE STUDY





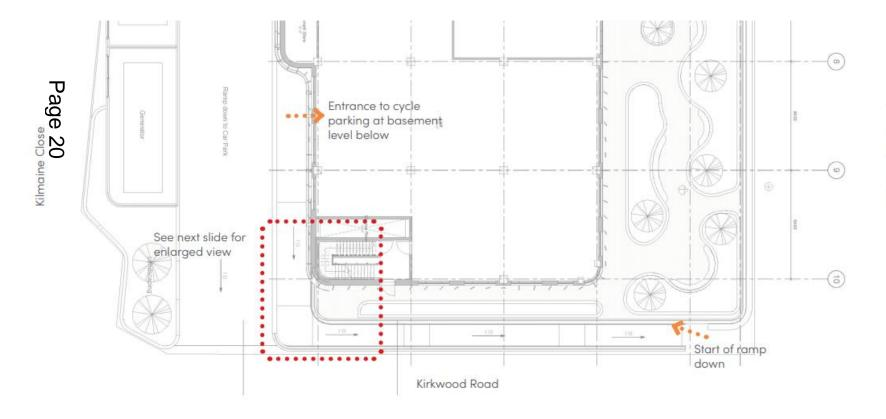
Frontage cycle parking



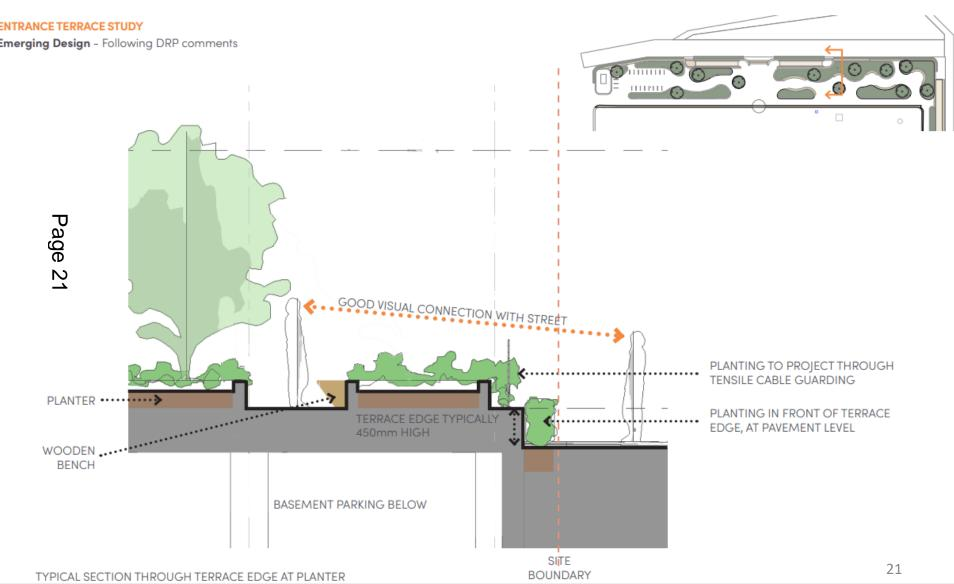
Façade Treatment

Cycling parking

- The access route has been designed following the guidance in Cambridge City Council's cycle parking SPD.
- The width of the upper section of the ramp is 1.8m wide and it has a gradient of 1:13, which meets local policy standards.
- Cyclists will make the turn where the space is widest (2600mm on the lower section).



Terrace



This page is intentionally left blank